

Commission meeting 2022

ICA Commission on Cartography and Children







Terms of reference



- Disseminating outcomes of activities and research. Deliverable: online bibliography, web links, social networks
- Developing stronger links between ICA and relevant international and regional organizations. Deliverable: contacts with the IGU Commission on Geographical Education, EUROGEO, etc
- Stimulating a debate on the different aspects of cartography for children in interest of collecting and publishing (in digital or/and printed format) the research results. Deliverable: organizing and representing the commission in events and publications related to this theme.



Terms of reference




- Following promotion of the use of web-based cartographic solutions for the geovisualization of data in School Cartography, including use of GIS software and web mapping services in schools. Deliverable: organizing and representing the commission in events and publications related to this theme.
- Providing support to the ICA Executive in relation to the rules, judging and other tasks related to the Barbara Petchenik Children's World Map Competition, including the popularization of the Barbara Petchenik Competition in social networks. Deliverable: appropriate support as required.



Last meeting



ICC 2019 Tokyo





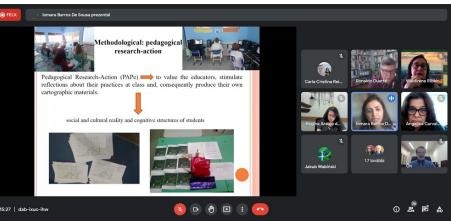


Online events



- ICC 2021: Pre-conference Joint ICA Workshop on Cartography connecting schools
- December 2-3, 2021 23 online presentations
- Commissions on Cartography and Children, Maps and Graphics for Blind and Partially Sighted People





Pre-conference workshop + meeting 2023

- Organization of a face-to-face (or hybrid) pre-conference workshop in South Africa
- Possible collaboration: Romola V.
 Thumbadoo (Carleton University) can help with local contacts



Commission meeting in ICC 2023

https://icc2023.org/



- European Association of Geographers (EUROGEO):
 - Events (Madrid online 2021, Ljubljana online 2021, Lesvos 2022)
 - International project (BIO-MAPS)
- IGU Commission on Geographical Education (CGE)
 - Events (London 2019, Istanbul online 2021, oncoming Paris 2022)







- International Children's Mapping Network Project (ICMN) Canada
- Participants: Carleton University Brazilian Universities (UNESP, USP) – ICA Commission on Cartography and Children
- Tentative Timeline:
- September 2022 Workshop Historical Background (Carleton University, Brazilian and ICA Colleagues)
 Perspectives and priorities (South African colleagues, all)
- November 2022 January, March, May, July 2023 Joint Zoom/Teams Partnership Development Workshops Priorities: Map competition preparation; longer term research funding applications by partners, inclusive of other potential partners; and conceptual planning for a) the cybercartographic digital atlas; b) with interactive chat room capacity; and c) engagement in virtual reality metaverse spaces
- July 2023 Conclusion of National Competitions, On-line year-end webinar/conference with colleagues, including children - Potential Showcasing of South African winners at the planned NACCW/FICE/FICA AFRICA Conference in Port Elizabeth South Africa
- August 2023 Participation and presentation at the ICC 2023; promotion of the longer-term initiative



Barbara Petchenik Competition 2021



 Drawings exhibited during ICC 2021 in Florence currently are in Carleton – they will be added to the Competition website in July





observo360.com/icadrawingexhibition



Barbara Petchenik Competition 2023



- No changes!
- Call to be sent in September 2022
- Theme: "A map of my future world"
- Preliminary deadline (to be arranged an approved): 1st May 2023
- National organizers participate in the voting process from 2019







Barbara Petchenik Competition 2023




- Barbara Petchenik Exhibition 2023:
- 30th Anniversary of the first exhibition in Cologne, Germany, in 1993







Retrospectiva argentina: Competencia Barbara Petchenik 1999-2019
 (2019) Instituto Geográfico Nacional de Argentina, Buenos Aires













2019: Searching options to follow the Children Map the World series

- ICC 2019 (July): Instituto Geográfico Nacional de España









Beginning 2021: Presentation of the book: The World drawn by Children (Barbara Petchenik International Competitions 2017 & 2019). Tribute to the 150th Anniversary of the foundation of the National Geographic Institute of Spain.







https://www.ign.es/web/ign/portal/libros-digitales/mundo-dibujado-por-los-ninos



The World drawn by children Barbara Petchenik International Competitions 2017 & 2019

PUBLISHED AS A TRIBUTE TO THE 150™ ANNIVERSARY OF THE FOUNDATION OF THE NATIONAL GEOGRAPHIC INSTITUTE OF SPAIN



El mundo dibujado por los niños Concursos Internacionales Barbara Petchenik 2017 y 2019

150° ANIVERSARIO DEL INSTITUTO GEOGRÁFICO NACIONAL DE ESPAÑA

Pilar Sánchez-Ortiz Jesús Reyes Carla Sena Temenoujka Bandrova



ho was Barbara Petchesik? e was born on 17 August 1939 in a rural area
















Interview to AKOS NAGY

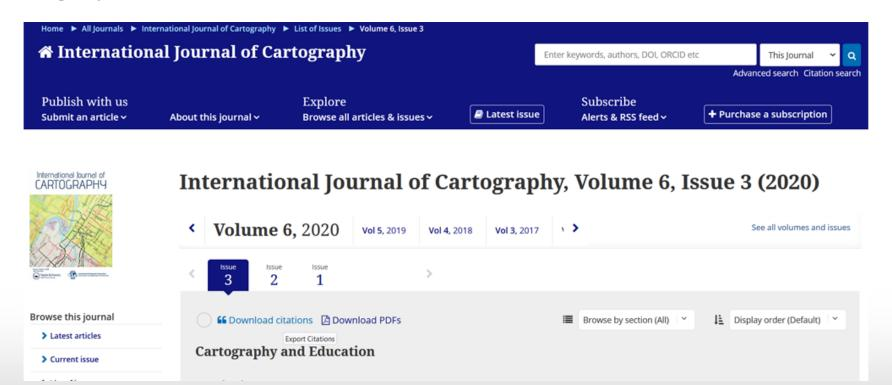
¿Qué nuevas experiencias te ofreció tu participación en el concurso?







2020: Special Issue on Cartography and Education of the International Cartographic Journal (IJC)







International Journal of Cartography, Cartography and Education, Volume 6, Issue 3 (2020)

- Introducing the special issue: some thoughts on school cartography, José Jesús Reyes Nunez (Pages: 267-269)
- Reflecting on the purpose of mapwork in primary schooling, Simon Catling (Pages: 270-283)
- **Gender differences in children's wayfinding**, Thorsteinn Sigurjónsson, Trine Bjerva & Jon Anders Græsli (Pages: 284-301)
- Cartographic materials and training for students' disaster response, Temenoujka Bandrova & Silvia Marinova (Pages: 302-315)
- School cartography in Brazil and its inclusive perspective, Carla Cristina Reinaldo Gimenes de Sena & Waldirene Ribeiro do Carmo (Pages: 316-330)
- Evaluating geovisualization for spatial learning analytics, Anthony C. Robinson, Cary L. Anderson & Sterling D. Quinn (Pages: 331-349)





Other collaborations with IJC:







2021: SDGs in Action - A generation's view

JOBSTMedia Präsentation Verlag & ICA Commission on Map Production and Geoinformation Management



Markus lohst

SDGs IN ACTION

Sichtweisen von Generationen



Water Us

Taglich benutzen wir Wasser. Viele von uns denken nicht wirklich danüber nach, woher es kommt, wie wir damit umgehen und was damit passiert. Noch vel weniger erfassen wir den Wasserverbrauch in den unterschiedlichen Produktionen. Die Herstellung von Lebensmittel und vielen anderen Gütern hangt von Wasser ab ich wünsche mir einen bewußten Umgang mit der kostbaren Ressource Wasser. We use water every day Many of us dent think much about where dis coming from, how we use it and what is finally happening with it. Eine ilss we understand the water consumption in the differen endanterier. The enderties of final den gewester generatier.

Der Anbau von Avorado in Mexiko oder Bumwolle in Usbekinan nunt Robneffe und Wasser in Trockenbeitspehieren. Diese Geber zeichne sind durch einen geringen Niederschaft zus. Beim Anbau wird offinalls auf wervolles Grundwasser zurückgegriffen um Felder zu bewässem oder Robneffe weiter verarbeiten zu kinnen. Folglich haben diese Anbausepionen mit sinkendem Grundwasserspiegt zu kinnfen. Der Trinkvasserversorgung der Bevölkerung

The cultivation of avocade in Mexico or cetten in Uzbekistan uses was materials and ter in and regions. These areas are characterized by low prospitation. Valuable grow water is often used for excituation to irrigate fields or to process the raw materials, it result, those growing was an extragaling with a decreating growthwater level. Supply

twocado, das durstige Superfood! / Avocado, the thirsty superfo Der Avocadoverkauf boomt. Allein in Deutschland hat sich der Avoc

Der Ausocadoverknei Doomt. Allein in Deuschland hat sich der Ausocadionsmun in den lexten füllig fahren mehr als verdoppelt. Ausocadionsmun als Super food und in der verganen Küchle sehr beliebt, ledoch sind Ausocados enterm dars given der in der verganen Küchle sehr beliebt, ledoch sind Ausocados enterm dars given zu der Frechteinen von a. 21/a. Ausocade werden 1000. Liter Wittendies benötigt. Deutschland beson im Jahr 2017 cs. 70.000 Mio. Liter virtuelles Wassen in Form von Ausocaden uns dem Auslache uns der Schale in Form von Ausocaden uns dem Auslache uns der Schale in Form von Ausocaden uns dem Auslache uns der Schale in Form von Ausocaden uns dem Auslache uns der Schale der Schale in Form von Ausocaden uns dem Auslache der Schale der der Schale der Schale der der Schale der Schale der der der der der der de

Janina (24) Student, Austria, 2019

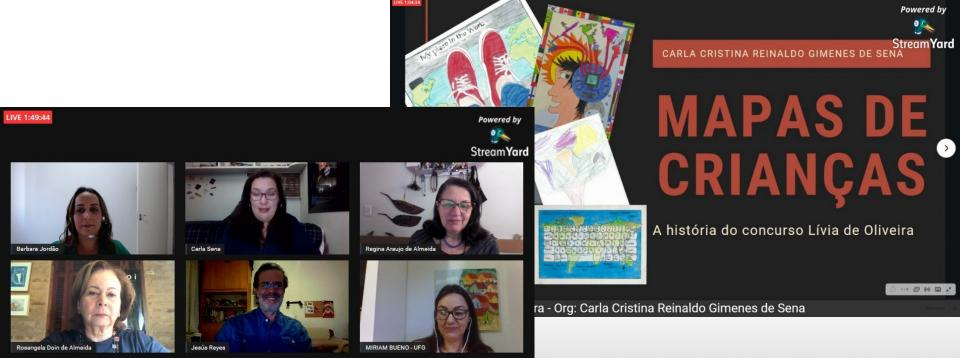
https://sdggeneration.cartography.at/







5 May 2021: Online presentation of the "Mapas de crianças" book (Children's maps)



Mapa de Criancas: a história do concurso





5 May 2021: Online presentation of the "Mapas de crianças" book (Children's maps)







https://editoraalfa.com.br/products/mapas-de-criancas-a-historia-do-concurso-livia-de-oliveira https://www.mapasdecriancas.com





December 2021: El Món d'Ahir cultural journal, nr. 21, pp. 192-205. Minoria Absoluta, Barcelona. Article entitled "Atles amb ulls de nens" (Atlas with children's eyes)



Tasks for the next months

- Planning and date for online meeting (finishing this year beginning 2023)
- Arrangements for the next book of the series "Children Map the World" (Barbara Petchenik Competitions 2021 & 2023)
- 19th General Assembly and 31st International Cartographic Conference – New terms of reference and Chair- (and Vice-Chair) person





Contact



THANK YOU...

For your participation in the meeting and commission activities

Chair-person:

Carla C. R. Gimenes de Sena Universidade Estadual Paulista (UNESP) Ourinhos – SP, BRAZIL E-mail: cacrisusp@gmail.com

Vice-Chair:

José Jesús Reyes Nunez Eötvös Loránd University Budapest, HUNGARY E-mail: jesusreyes@ik.elte.hu