1st Commission meeting 2018



ICA Commission on Cartography and Children





TOPICS:

- Website and Facebook profile
- Poster on Sustainibility for ICA UN
- Publications
- Barbara Petchenik Competition 2019
- Meetings
- Opinions...





Petchenik Competition

WECOMAPS

Newsletters Members Meetings Proceedings Terms History

Bibliography Links COMMISSION ON CARTOGRAPHY AND CHILDREN



WELCOME TO THE WEBSITE OF THE ICA COMMISSION ON CARTOGRAPHY AND CHILDREN

RESULTS OF THE BARBARA PETCHENIK COMPETITION 2015





If you want to become a member of our commission, please click here To send any comment related to the CCC site please click here

> from 2011: Jesús Reyes Nunez 2007-2011: Temenoujka Bandrova & Jesús Reyes Nunez 2004-2007: Patrick Wiegand & Jesús Reyes Nunez 2000-2004: Jacqueline Anderson & Derek A. Parent


http://lazarus.elte.hu/ccc.htm

Screenshot: June 2,2016



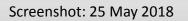


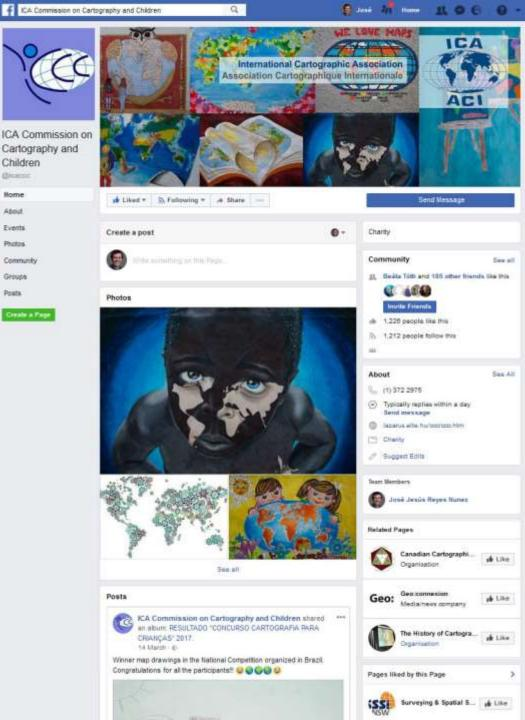
- It was made public on July 21, 2012
- Main aim: to make known the Commission activities for a wider spectrum of people
- Dissemination of materials related to Cartography and Children
- Address: <u>www.facebook.com/icaccc</u>





- Number of *likes* in 2013: 310
- Current number of likes (25/05/2018):
 1226

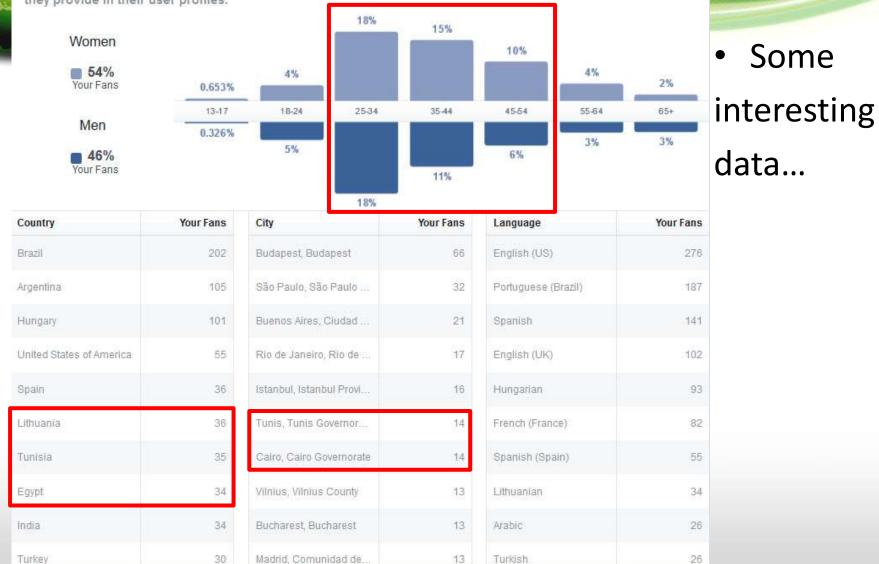




Facebook profile

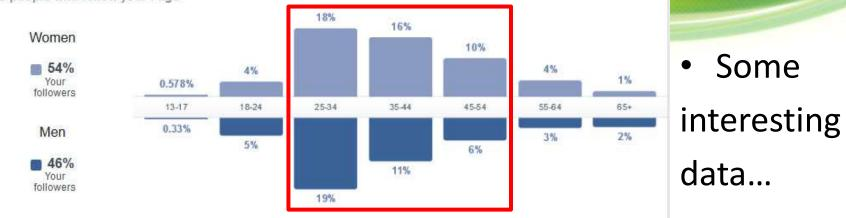
Aggregated demographic data about the people who like your Page based on the age and gender information they provide in their user profiles.

CO



Facebook profile





Country	Your followers	City	Your followers	Language	Your followers
Brazil	199	Budapest, Budapest	62	English (US)	275
Argentina	104	São Paulo, São Paulo	32	Portuguese (Brazil)	184
Hungary	93	Buenos Aires, Ciudad	21	Spanish	140
United States of America	54	Istanbul, Istanbul Provi	17	English (UK)	103
Lithuania	38	Rio de Janeiro, Rio de	17	Hungarian	85
Spain	35	Vilnius, Vilnius County	14	French (France)	80
Tunisia	35	Tunis, Tunis Governor	14	Spanish (Spain)	55
Egypt	34	Cairo, Cairo Governorate	14	Lithuanian	36
India	34	Madrid, Comunidad de	13	Turkish	27
Turkey	31	Bucharest, Bucharest	12	Arabic	25

ICA

ACI

Facebook profile

ĆĆ



Posts	Reach	Clicks/actions	Published
Winner map drawings in the Nationa Competition organized in Brazil.	al 400 •	48	14 March 2018 at 07:20 José Jesús Reyes Nunez
ICA Commission on Cartography an Children shared Bulgarian Cartograp		26 •	13 January 2018 at 08:46 José Jesús Reyes Nunez
ICA Commission on Cartography an Children shared a link.	d 1.3K	97	26 December 2017 at 08:36 José Jesús Reyes Nunez
We wish a Merry Christmas for all ou friends and colleagues!	ır 451 •	46	23 December 2017 at 10:28 José Jesús Reyes Nunez
Celebrating GIS Day in Bulgaria! :) :)	:) 605 ø	33 ■	16 November 2017 at 08:44
Barbara Petchenik Exhibition during XXVIII National Cartographic Congre		43 •	12 November 2017 at 07:42 José Jesús Reyes Nunez
An invitation to participate in the 7th International Conference on Cartogra	383 aphy •	23 •	25 September 2017 at 17:46 José Jesús Reyes Nunez
ICA Commission on Cartography an Children updated their cover photo.	d 490	36 •	21 August 2017 at 08:46 José Jesús Reyes Nunez
Photos taken during the Cartography Children sessions and the Commission		56	12 July 2017 at 09:53 José Jesús Reyes Nunez
The National Geographic website reporting on the results of Barbara	2K	171	11 July 2017 at 06:55 José Jesús Reyes Nunez
Map drawings selected by the International Jury during their meetin	ig in	520	9 July 2017 at 05:37
28th International Cartographic Conference (Washington DC, July 2-	-7, 5.1K	463	6 July 2017 at 14:39

• Some

interesting data...

Poster on Sustainibility



The Global Goals

Tagget: by 2010, evoure that all pirts and take complete free, evaluative and quarky antraxy was incontexy relaxation inading to relevant and Dould a Photos learning encourse. And elementar gendre dispatitive i orderatios and ensure seaal accore to all hereit of industation and excational training for the surversitie, including persons with shadd their, indigenous peoples; and chiltere is volvestable instantion. 4: Education

indicators: teachers in primary education, school life spectancy, out of children of primary school age and out of school adolescentes of lower secondary school age



Every person - child, young or adult - should be able to benefit from educational opportunities designed to meet his/her basic learning needs.

These needs comprise both essential learning tools (such as literary, ceal expression, nameracy, and problem solving) and basic learning contents (anowledge, skills, volues, and attitudes), indispensable to human beings to survive, allowing them to fully develop their capacities, living and working with dignity, improving life quality, making well-founded decisions, and continuing to learn.





Cartography can play an important role in the goals proposed by the United Nations, Learning how to guide one's self into the geographic space, read maps and know how to use them as a spatial representation with a specific language is essential for the formation of autonomous citizens.

Children who draw maps nowadays will be more conscious adults about the geographic space!



The main goal of the ICA Commission on Cartography and Children is promote the use and enjoyment of maps by children and young people Commission on Cartography and Children with the collaboration of Commission on Maps and Graphics for Blind and Partially Sighted People and Commission on Education & Training

 Task proposed by ICA President in the Vienna meeting 2016



Publications



June 6,2018: ICA News – Publication Policy



International Cartographic Association Association Cartographique Internationale

ICA Newsletter

Table of contents

- ICA Publications and Publication Policy first Publication Volume is online
- eCARTO News May 2018
- President's Blog: New Working group Cartographic Body of Knowledge (CartoBoK)
- Upcoming events

ICA Publications and Publication Policy — first Publication Volume is online

In 2017 the EC introduced a new publication policy, which focuses on the conference proceedings. In order to give them an adequate visibility and reputation, a conference publication series has been established, which is administrated and hosted by a professional publisher. There are three publication options, depending on the review and the extent of the papers: ICA Advances, ICA Proceedings and ICA Abstracts.

The benefits will be manyfold:

- · Visibility: one single point of contact for the publications of ICA events
- · Reliability: the publications will be available at the time of the conference
- · Open Access: the publications are published online and under the Creative Commons licence
- Reputation: the publisher will suggest the ICA Advances and Proceedings for inclusion in several data bases and indices (e.g. Scopus, Web of Science)
- Standardization: one standardized format of the publications

This new policy will not interfere with publications in ICA related journals; in contrast, it will provide an excellent basis for developing high-level journal publications.

New ICA conference and events publications

Starting in 2017, the ICA records the outcomes of their Conferences like ICC, RCC as well as all other ICA events in three official publication outlets, which are hosted by a commercial publisher, Copernicus GmbH:

- Advances in Cartography and GIScience of the International Cartographic Association (short: Advances of the ICA) (single-blind peer review based on a full paper) – termed Advances in the following;
- Proceedings of the International Cartographic Association (short: Proceedings of the ICA) (single-blind peer review based on submitted abstracts, developed to full paper) – termed Proceedings in the following;
- Abstracts of the International Cartographic Association (short: Abstracts of the ICA) (single-blind peer review based on submitted abstracts; publication of abstract only) – termed Abstracts in the following.

With these three series, the ICA can offer excellent opportunities for their authors to present their work – full papers for more research-oriented work, abstract based full papers for advanced work-inprogress, as well as abstracts for practically oriented work or artwork, which typically are not adequately represented in a full paper.

For the ICC and for the RCC, Advances and Proceedings are published; for other ICA events, either Advances or Proceedings are published. Exceptions from this general rule require prior approval by EC. All event formats have the option to also publish the Abstracts.

These publications are generated from all ICA events. Organisers will be required to provide Copernicus with camera-ready manuscripts in pdf format, together with the respective metadata, four to six weeks prior to the scheduled meeting, depending on the size of the event. For each published paper a moderate APC (article processing charge) has to be paid (as of January 1st it is €17,50). This sum should be included in the event fees.





May 30,2018: First volume of the "Proceedings of the ICA" series



Proceedings of the ICA

| ICA | ICA Publications |

Conference Publications of the Int. Cartographic Association

About
Articles
Review process
Licence & copyrigh
Publication ethics
Article level metric
ICA Word template
ICA LaTeX templat

ACCESS ARTICLE LEVEL

The Proceedings of the International Cartographic Association (Proceedings of the ICA) are the series of peer-reviewed proceedings published by the International Cartographic Association. The papers of this series are peer-reviewed on the basis of an extended abstract. The Proceedings of the ICA are open-access publications; they are published under the **Creative Commons Attribution 4.0 License** and the authors retain the copyright.

The series has a long tradition going back to the first Cartographic Conference in Frankfurt am Main, Germany, in 1962. Proceedings of International Cartographic Conferences (ICC) were compiled by the local organizing committees for ICA. The series was newly established in 2017. Thus, the Proceedings of the International Cartographic Association are a continuation of the Proceedings of International Cartographic Conferences (ICC). They are **available online**, starting with ICC 1993.

Copernicus Publications makes sure that the online, open-access publications are indexed and archived worldwide in electronic archives, search engines, and databases, in order to guarantee their maximum dissemination and impact. Proceedings of the ICA is archived and indexed in

eArchives

- Portico
- CLOCKSS

Indexing and abstracting services

Astrophysics Data System (ADS), Gale/Cengage, GeoRef, Google Scholar, J-Gate ProQuest, World Public Library



| Imprint

Copernicus Publications

Search artic	les
Search	
Author	• 0

Search web pages	
Search	Q





May 30,2018: First volume of the "Proceedings of the ICA" series



Proceedings of the ICA


De transmissioner en de la companya				1111	1 411541
	ICA ICA Publications	19	Proceedings of the ICA		Ast was
Conference Publications of the	Volumes	ACI	F TCR 1 TCR Publications		
About Articles Review process	Volume 1, 2018 28th International Cartographic Conference 2–7 July 2017, Washington DC, USA C. A. Brewer	Adolat. Adolat. Adolat. Reference Notices Reference Notices Listence Notices		(contrail) (contrail) (contrail) (contrail) (contrail) (contrail)	Seerch web pages
Licence & copyright Publication ethics Article level metrics		Artiste level testetos ICA Word Denglate. ICA LatteX template	10 search results for abstract "sche 16 view 2018 Horizal Assag and spatial thicking Serie Mark Varunda Castellar and Pr Pres Dit Corrupt money. 1.18, http:		
ICA Word template ICA LaTeX template			Notive Chicard Youngak Kang Heis, Jell, Cartage Assen, J. 25, http: 29 May 2028 Teaching Spatial Thinking with the 1 Groupsy Is, Oha, Chal Sue Iwang, an	erns of stations' encouraged in field trip by chaoticing the log data m/McCorgrin.1194Au-pero 1: 59-5910, 2010 Reflexat Alles of Xorea in U.S. Secondary Level Education of Inequare Close moderne Close	
			18.9%2 2018 Cartography functing and the devel formatic 5, Duarta. Non. Int. Cartogr. Assoc. 1, 33, 2019 10.9%2 2018 Fundation of adapted Socks and the Carto Cartoria Associatio formatics die	Represent of spatial Minking in Brazillan geography Institution ecided org/10.51944/cs-eroc 2-02.0018.2010 m use of Tactile Cartography at public schools in the State of Silo Paulo, Bradi	
			10 May 2018 Brief entroperties on Hermanian at Intran Kinghatewar and Inak Beats & Rend, 201. Cartage America, 1, 10, May 19 May (2018) Maps morell (Contains Allas of 1175 Violation, 12448)		
			56 May 7018		

International Map Year; Results and Deplications Barry Kystach, Ferjan Creeding, Alexe Backler, Sarana Centere, VR Vedenisk, David Parkaen, and Ayake Kapawa





2017: Last volume of "Children Map the World" series by Esri Press



Children Map the World: Commemorating the International Map Year

José Jesús Reyes Nuñez, Carla Cristina R. G. de Sena, Necla Uluğtekin, Pilar Sánchez-Ortiz Rodríguez, editors

Children Map the World: Commemorating the International Map Year, volume 4, presents 50 maps created by children ages 5 to 15 for the 2015 International Cartographic Association map design competition, held in Brazil. These drawings convey powerful messages and emotions that reflect the competition's theme, "My Place in Today's World." This volume includes a special atlas of 50 additional maps selected from previous competitions and dedicated to the International Map Year. Featured in part two of this book, the atlas reflects a worldwide celebration of these creative maps.

Children, parents, teachers, and map enthusiasts will delight in the work of these imaginative young cartographers. The children's representations of the world and life on it illustrate their many perspectives on the state of our planet, from optimism to pessimism, grandeur to lightheartedness, and beauty to sobering (and sometimes frightening) truths.

Print: ISBN: 9781589484788, Part Number: 153016 Pages: 140, 8 x 10 inches, Paperback, April 2017, \$29.99 USD



Bad news:

- Entries exhibited in ICC 2017 were lost when they were posted to Carleton (Canada) ⁽³⁾
- Raster copies made by the international coordinator (Peter van der Krogt) – website was updated using them

Barbara Petchenik Competition 2019



https://childrensmaps.library.carleton.ca/



Archive of The Barbara Petchenik Children's Map Competition



Home Maps About Us

Welcome to the Archive of the Barbara Petchenik Children's Map Competition. The Carleton University Library maintains the archive of this collection. Through this website, users can search and browse through all children map entries since 1993. The competition is held every 2 years and in addition to displaying the images online, Carleton University Library archives the physical copies of all the map entries.



Search

Search

Search Map Titles, Artist Names, and School Information

rowse the Various Competitions

- 2017
 2015
 2013
- 2011
 2009
- 2007



CA Commissio





Rules of the competition:

- No changes for participants!
- After previous contacts with international coordinator, Peter van der Krogt:
 - Deadline: May 1, 2019
 - Address to send the entries: the same (University of Amsterdam)



Public award:

- Traditional, printed public vote
- Considering other options that could be proposed by the local organizers of the exhibition





Creativity award to be given by the ICA Commission on Art and Cartography



CHAIR

Sébastien Caquard, Department of Geography, Planning and Environment, Concordia University, Montreal, Canada

VICE-CHAIR Julia Mia Stirnemann, University of the Arts, Bern, Department of Communication Design, Switzerland

EXECUTIVE LIAISON Sara Fabrikant, Department of Geography, University of Zurich, Switzerland





Judging Commission (May-June-July 2017):

Chair-person: Pilar Sánchez Ortiz Members: Colleagues to be invited on May 2019





Important change:

National organizers are invited to participate in the voting process previous to the International Exhibition (June 2019)

- Official invitation to be sent by e-mail
- Voting by e-mail
- Following the same rules that Judging Commission
- Votes counted by Chair-person, together with votes sent by members of Judging Commission
- Final decisions: Judging Commission during ICC 2019



- Commission meetings:
 - 7th International Conference on Cartography and GIS, Sozopol, Bulgaria (13–17 June 2018)
 - X Colóquio de Cartografía para Crianças e Escolares,
 São Paulo, Brazil (4–7 July 2018)
 - 29th International Cartographic Conference (ICC 2019), Tokio, Japan (2–7 July 2019)



 If members plan to participate in international/ regional/national events and they are interested to spread the activities developed by our Commission – contact Commission Chair or Vice-Chair (to send a info and presentation about ICA and Commission on Cartography and Children)



THANK YOU...

For your participation in the meeting and Commission activities

Chair-person:

Carla C. R. Gimenes de Sena Universidade Estadual Paulista (UNESP) Ourinhos – SP, BRAZIL E-mail: cacrisusp@gmail.com

Vice-Chair:

José Jesús Reyes Nunez Eötvös Loránd University Budapest, HUNGARY E-mail: jesusreyes@caesar.elte.hu